## Plates



Plate 1: Typical characteristics of the massive, rubbly variety of the Font Hill limestone.



Plate 2: Soils overlying the limestone




Plate 3 Site 1- Disturbed dry limestone forest. Note dense growth of forest vegetation and cleared dried plants at the bottom of the image.



**Plate 4.** Site 1 – Ruinate pastureland across from the Wyndham Hotel.



**Plate 5.** Site 1 - Limestone substrate with thin patches of soil.



Plate 6. Site 1 – Numerous saplings at margins of dry limestone forest.



Plate 7 Site 2 – Dam surrounded mainly by Acacia plants.



Plate 8. Site 3 – Disturbed dry limestone forest.




Plate 9. Site 3 – Hops bush, one of the dominant shrubs at a number of sites.



Plate 10. Site 4 – Acacia Thicket.



**Plate 11.** Site 4 – View overlooking the White Witch golf course.




Plate 12. Site 4 – View overlooking dry limestone forest and the Ritz-Carlton.



Plate 13. Site 5. Disturbed dry limestone forest bordered by Acacia thicket.



Plate 14. Site 6 – Dry limestone forest on the golf course.



Plate 15. Site 6 – Vegetation found around the golf course.



Plate 16: Entrance to Half Moon Golf Course



Plate 17: Nursery Dam Owned by Rose Hall



Plate 18: The Less Pristine Doctors Dam



Plate 19: A Typical View of Mount Zion



Plate 20: Rhyne Park Housing Scheme



Plate 21: Trail Bikes Bringing Tourism to Mount Zion



Plate 22: Visitor Look-Out being Built by Citizens in Mount Zion



Plate 23: Fishermen's Solution to Flooding (Grange Pen Beach)



Plate 24: Dumping at Long Bay